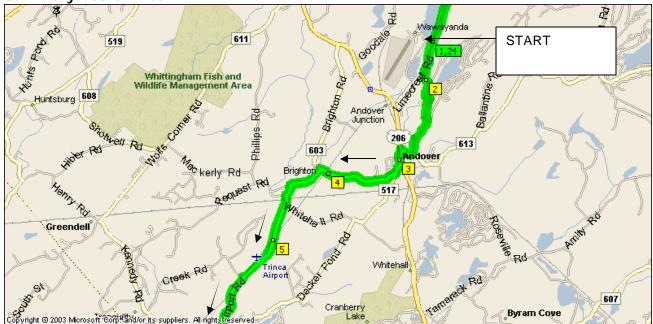
## **Cue Sheet**

Summary: 53.0 miles



Mileage Start Kittatinny Park Limecrest Rd, Newton, NJ 07860

RIGHT (South) on Limecrest Rd LEFT on OLD CREAMERY ROAD

RIGHT onto LENAPE AVE

RIGHT on HILLCREST LENAPE RD Right Road Andover-Mohawk rd

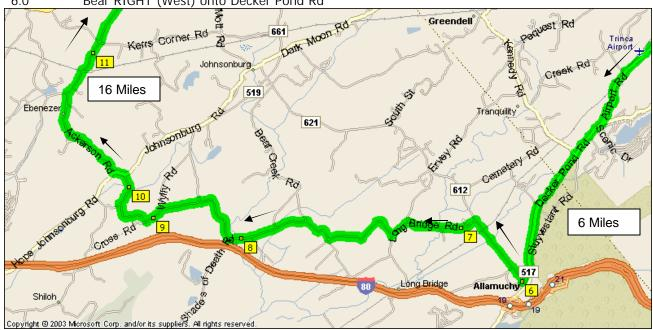
Junction of RT206 & Andover-Mohawk Rd

Straight Over at Light onto SMITH ST / LEFT on RAILROAD AVE

2.1 BEAR RIGHT at TRAFFIC LIGHT continuing on BRIGHTON AVE

3.3 LEFT on PEQUEST RD

- 4.0 LEFT (South) onto Airport Rd
- 4.5 stay on Airport Rd [Junction St] (South)
- 6.0 Bear RIGHT (West) onto Decker Pond Rd



8.3 RIGHT onto Old Hackettstown Rd

8.5

RIGHT (North) on onto CR-612 [Johnsonburg Rd]

- 9.6 LEFT (South-West) onto Long Bridge Rd
- 10.8 RIGHT (North) onto Shades of Death Rd
- 13.5 RIGHT (North) onto Southtown Rd
- 14.3 LEFT (South-West) onto Heller Rd
- 14.8 Road name changes to Heller Hill Rd
- 15.6 RIGHT (North-East) onto Local road(s)
- 16.1 LEFT (West) onto Johnsonburg Rd [Hope Johnsonburg Rd]
- 16.3 RIGHT (North) onto Ackerson Rd

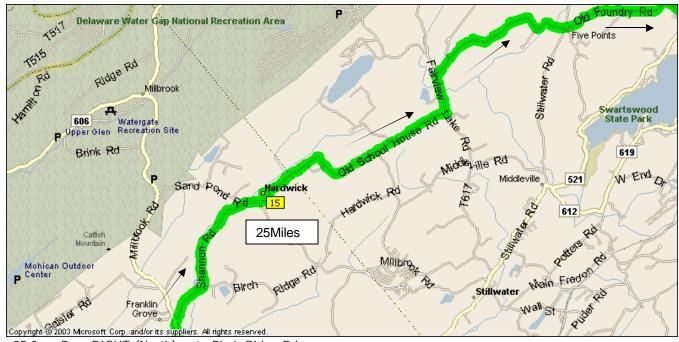


- 17.7 RIGHT (East) onto Silver Lake Rd [Silver Lake-Marksboro Rd]
- 19.8 Bear RIGHT (North-East) onto SR-94
- 20.0 LEFT (North) onto Local roads Hardwick RD / Valley Rd / Spring Valley Rd
- 23.3 RIGHT (North) onto Millbrook Rd

CARE HERE!

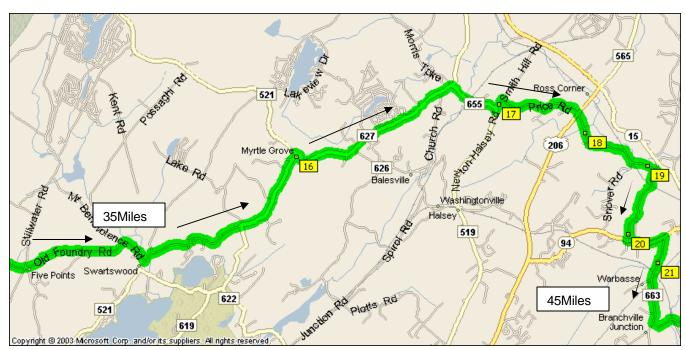
**ALLAMUCHY** 

HILL



- 25.0 Bear RIGHT (North) onto Birch Ridge Rd
- 25.6 Keep LEFT onto Shannon Rd turns into Old School House Rd HARDWICK
- 30.4 LEFT (North) onto Fairview Lake Rd
- 30.9 Bear RIGHT (North-East) onto Old Foundry Rd

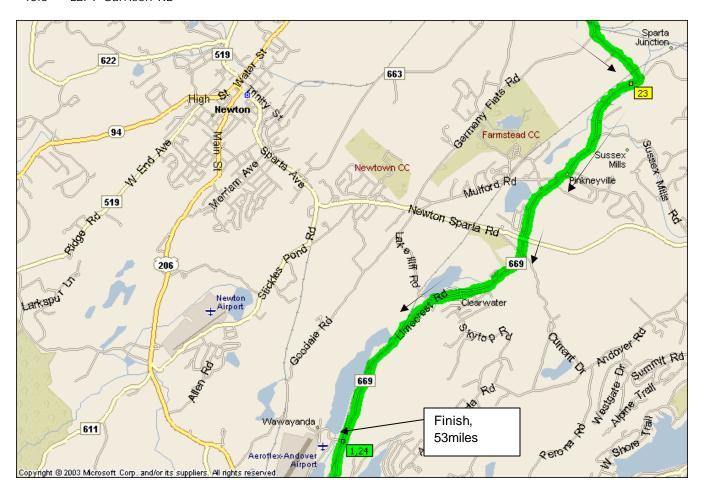
FIVE POINTS



- 34.5 Bear RIGHT (East) onto Mt Benevolence Rd
- 34.9 LEFT (North-East) onto CR-521 [West Shore Dr]
- 37.7 RIGHT (East) onto CR-627 [Branchville Lawson Rd]
- 40.1 Turn RIGHT (South-East) onto Morris Tpke [CR-655]
- 40.8 Turn LEFT (North) onto Smith Hill Rd [RT519]
- 41.0 RIGHT (South-East) onto Price Rd
- 42.1 Road name changes to Decker Rd
- 43.2 LEFT (East) onto Morris Statesville Rd

CARE Crossing RT206

- 43.5 RIGHT (South) onto Mudcut Rd [VL View Rd]
- 44.6 LEFT (East) onto SR-94 [Morris Farm Rd]
- 45.1 RIGHT (South) onto CR663 [Warbasse Junction RD]
- 46.3 LEFT Garrison RD



CARE!

- 46.8 RIGHT (South) onto Sunset Inn Rd [Sunset Inn Limecrest Rd]
- 48.2 RIGHT (West) onto Limecrest Rd
- 53.0 Arrive Back at Parking Lot Kittatinny Park